



LMX<sup>®</sup> System Overview

The simple, affordable way to Locate & Mark™ utilities in the field

LMX Ground Penetrating Radar (GPR) systems are designed & optimized for utility locating, making the LMX a natural addition to your locating workflow.

LMX® GPR systems complement traditional pipe and cable locators and allow you to Locate & Mark®:

- Metal utilities, including pipes and cables
- Non-metallic pipes, including PVC and asbestos cement
- Concrete storm and sewer systems
- Utilities where installed tracer wiring has failed
- Underground storage tanks and drainage tiles
- Septic system components
- Non-utility structures such as vaults, foundation walls and concrete pads



#### Lead Acid Gel Cell Battery

- Long lasting
- Swappable



### **On-site Reports**

Produce instant on-site reports from your display unit



### **Integrated GPS**

Integrated GPS receiver for geo-referencing data



#### Lightweight Fiberglass Cart Frame

- No metal parts that would interfere with GPR signals
- Rugged, all-terrain cart with integrated odometer, easily maneuverable over any surface



### USB

USB for easy data transfer



#### Wi-Fi

Built-in Wi-Fi capability



# High visibility touch screen display unit

- Free lifetime system software updates
- User selectable languages
- Metric and US Standard units



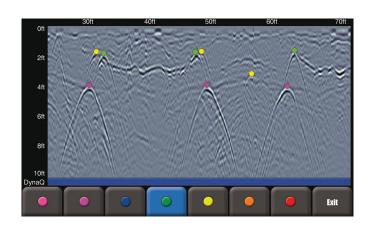
### **GPR Sensor**

- Patented ultra-wideband (UWB)
  250 MHz GPR antenna
- DynaT<sup>™</sup> for Dynamic Target enhancement
- Offers perfect balance of depth penetration (up to 8m/26 ft) & high resolution



# Color-coded field interpretations

Classify your targets in real-time by selecting a color option and touching the screen



### **Grids & Depth Slices**

Complete coverage of complex areas

# Flexible & guided grid collection

The LMX200™ guides you through setup with pre-selected grid sizes. Stop lines early, or skip lines.

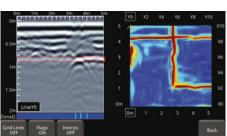
# In-field Depth slices


Process grid data into depth slices and move down through your data to visualize targets at different depths.

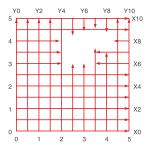
# Depth Slice through multiple grids on-site

In MapView, visualize all your grids at once for a complete picture.









### Obstacle avoidance

System guides data collection around an obstacle in your grid.

# **Features** unlocked with GPS

## SplitView - Real-time MapView during data collection

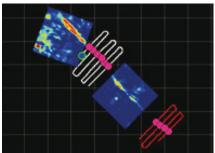
- Ensure full site coverage by visualizing your survey path
- See interpretations as you add them
- Review data for subtle targets that you may have missed
- Know your location, and go back to areas of interest

# Visualize your entire survey in • See your survey path, depth slices, field

interpretations, flags and lines

**MapView** 

• Toggle layers on and off to focus on the elements of interest



# **Export geo-referenced data**

| $\Delta$ | Α     | В            | С         | D          | E          | F             |
|----------|-------|--------------|-----------|------------|------------|---------------|
| 1        | Tool  | Position (m) | Depth (m) | Latitude   | Longitude  | GPS-Elevation |
| 2        | Point | 0.72         | 0.18      | 38.8345202 | -9.1821844 | 16.63         |
| 3        | Point | 0.83         | 0.7       | 38.8345201 | -9.1821826 | 16.6          |
| 4        | Point | 1.12         | 0.75      | 38.8345187 | -9.1821798 | 16.59         |
| 5        | Point | 1.63         | 0.19      | 38.8345172 | -9.1821759 | 16.56         |
| 6        | Point | 1.63         | 0.68      | 38.8345172 | -9.1821759 | 16.56         |

Spreadsheet (.CSV) file with flags and interpretations



KMZ output of lines, grid locations, interpretations, and screenshots



#### Weight & Dimensions **Size:** 100 x 70 x 115 cm (39.4 x 27.6 x 45.3 in)

Weight: 22 kg (48 lbs) Display Unit size: 21 cm (8 in) diagonal

12 Volt Sealed Lead Acid Gel Cell

Battery Capacity: 9.0 Ah **Weight:** 3.6 kg (7.9 lbs) Battery Life: 4 - 6 hours Charger: 110 - 240V

#### Environmental & Temperature

Ruggedized, environmentally sealed unit and connections

Operating temperature range: -104 to 122°F (-40 to 50°C)

#### Regulatory Specifications

Meets FCC 15.509, IC RSS-220 and ETSI EN-302066

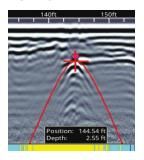
# **LMX100** and **LMX200** Features

# Rapidly locate metallic and non-metallic utilities


### **Enhance your productivity**

No complex settings – Just press Start and push the cart

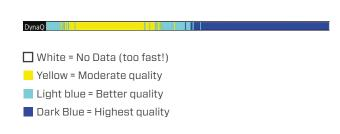
#### **Easy Depth Calibration**



#### Pinpoint Depth & Location



#### Dynamic Stacking (DynaQ®)




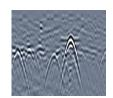
Use hyperbola-fitting to ensure accurate depth measurements and backup over the target to display its location and depth

Better data quality with DynaQ - automatically adjusts stacking (averaging) based on your survey speed

## Increase your target confidence in the field with image optimization

#### **Preset Filters**





**Adjustable Gain** 








Optimize visibility of your targets with preset filters & gain

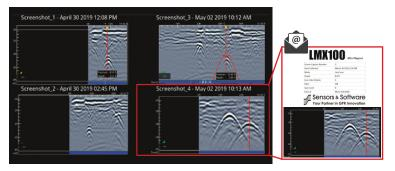
#### Dynamic Target Enhancement (DynaT™)



Enhance small, medium & large targets


#### Get faster deliverables

#### In-field Screenshot Gallery & Wi-Fi mini-reports



Manage & review your screenshots and email them in a Wi-Fi mini-report from the field to share key collection information and images

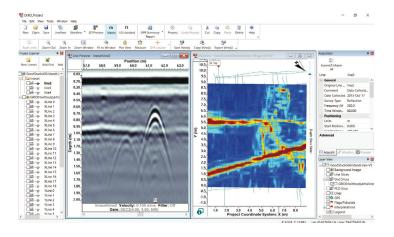
#### Geo-tagged information for reports & archiving




All screenshots are geo-tagged and exported in a KMZ file that is easily displayed in Google Earth™

# **LMX200** Enhanced Upgrade


- Project organization (up to 9 projects)
- Data export of GPR lines, grids and screenshots
- EKKO\_Project™ PC software for analysis and reporting





**Interpretations on GPR lines** 





**Depth slices from GPR Lines** 

#### EKKO\_Project

- Save GPR lines, grids, photos and other files as a single project (.GPZ) file
- Automatically create GPR summary reports (PDF)

#### **Optional Utility Suite**

Includes LineView, SliceView and Interpretation modules

# **Comparison Table**

| Feature   | LMX100™     | LMX200™                       | LMX200™ Enhanced                                    |
|---|-------------|-------------------------------|---|
| Real-time Locate & Mark   | ✓           | ✓                             | ✓   |
| Grid Scan Mode  |             | ✓                             | ✓   |
| In-field depth slicing  |             | ✓                             | ✓   |
| External GPS option   |             | ✓                             | ✓   |
| GPR Data export and EKKO_Project GPR<br>Analysis, Processing and Reporting Software |             |                               | ✓   |
| File Management   | Screenshots | Lines, Grids &<br>Screenshots | 9 Projects containing Lines,<br>Grids & Screenshots |

### Useful resources to make the most of your LMX:

- Webinars, Training Videos and other Free Online Resources (Available on www.sensoft.ca)
- Contact us to learn more about our training offerings



#### Sensors & Software Inc.

1040 Stacey Court Mississauga, ON Canada L4W 2X8

p. +1 905 624 8909 +1 800 267 6013 (Toll free)